# Attachment D

PLEASE RESPOND ELECTRONICALLY TO TERESA GARCIA 2ND FLOOR, 602-262-7399



To: Departments Concerned

Date: January 12, 2024

From: Joshua Bednarek Planning & Development Department Director

Subject: P.H.O. APPLICATION NO. PHO-2-24--Z-127-96-6 – Notice of Pending Actions by the Planning Hearing Officer

- 1. Your attention is called to the fact that the <u>Planning Hearing Officer</u> will consider the following case at a public hearing on February 21, 2024.
- 2. Information about this case is available for review at the Zoning Counter in the Planning and Development Department on the 2nd Floor of Phoenix City Hall, telephone 602-262-7131, Option 6.
- Staff, please indicate your comments and respond electronically to pdd.pho@phoenix.gov or you may provide hard copies at the Zoning Counter in the Planning and Development Department on the second floor of Phoenix City Hall by <u>January 19, 2024</u>.

# **DISTRIBUTION**

Mayor's Office (Tony Montola), 11th Floor City Council (Stephanie Bracken), 11th Floor Aviation (Jordan D. Feld ) CED (Michelle Pierson), 20th Floor Fire Prevention (Joel Asirsan), 2nd Floor Neighborhood Services (Gregory Gonzales, Lisa Huggins), 4th Floor Parks & Recreation (Todd Shackelford), 16th Floor Public Transit (Michael Pierce) Street Transportation Department (Maja Brkovic, Josh Rogers, Alan Hilty, Chris Kowalsky), 5th Floor Street Transportation - Ped. Safety Coordinator (Kurt Miyamoto), 5th Floor Street Transportation - Floodplain Management (Tina Jensen, Priscilla Motola, Rudy Rangel), 5th Floor Water Services (Don Reynolds, Victor Romo), 8th Floor Planning and Development (Joshua Bednarek, Tricia Gomes). 3rd Floor Planning and Development/Information Services (Ben Ernyei, Andrew Wickhorst), 4th Floor Planning and Development/Historic Preservation Office (Kevin Weight), 3rd Floor Planning Hearing Officer (Byron Easton, Teresa Garcia), 2nd Floor Village Planner (Matteo Moric, Ahwatukee Foothills) Village Planning Committee Chair (Andrew Gasparro, Ahwatukee Foothills Village)



### APPLICATION FOR PLANNING HEARING OFFICER ACTION APPLICATION NO: PHO-2-24--Z-127-96-6 Council District: 6

Request For: Stipulation Modification

**Reason for Request**: Request to modify Stipulation 1 regarding general conformance with the site plan dated October 15, 1997.; Request to delete Stipulation 2 regarding a Comprehensive Sign Plan.;

Technical Correction to Stipulation 3.; Request to modify Stipulation 7 regarding building height.; Request to delete Stipulation 8 regarding a landscaped entryway.; Request to delete Stipulation 9 regarding landscaped pedestrian walkways.

### **Contact Information**

Name	Relationship Type	Address	Phone	Fax	Email
Thistle Income Partners LLC	Applicant	2765 Sand Hill Road, Suite 200	602-382-6824		ngriemsmann@swlaw.com
Snell and Wilmer, LLP, Noel Griemsmann	Representative	1 East Washington Street, Suite 2700, Phoenix, AZ 85004	602-382-6824		ngriemsmann@swlaw.com
Thistle Income Partners, LLC c/o Menlo Equities	Owner	2765 Sand Hill Road, Suite 200, Menlo Park, CA 94025	602-382-6824		ngriemsmann@swlaw.com

**Property Location**: Southeast corner of 48th Street and Thistle Landing Drive **Acreage**: 40.36

### **Geographic Information**

Zoning Map	APN	Quarter Section
B11,A11	301-84-763	Q09-39
A11	301-84-764	Q010-39
A11	301-84-765	Q010-39
B11,A11	301-84-762	Q09-39
Village:		

Ahwatukee Foothills

An applicant may receive a clarification from the city of its interpretation or application of a statute, ordinance, code or authorized substantive policy statement. To request clarification or to obtain further information on the application process and applicable review time frames, please call 602-262-7131 (option 6), email zoning@phoenix.gov or visit our website at <a href="https://www.phoenix.gov/pdd/licensing-time-frames">https://www.phoenix.gov/pdd/licensing-time-frames</a>

A Filing Fee had been paid to the City Treasurer to cover the cost of processing this application. The fee will be retained to cover the cost whether or not the request is granted

I declare that all information submitted is true and correct to the best of my knowledge and belief. I acknowledge that any error in my application may be cause for changing its normal scheduling.

Signature:		DATE:	
Fee Information			
Fee	Fee Waived	Fee Date	Purpose
\$1,725.00	\$0.00	12/11/23	PHO (3+ stipulations)

ONE EAST WASHINGTON STREET SUITE 2700 PHOENIX, AZ 85004-2556 602.382.6000 P 602.382.6070 F

Noel J. Griemsmann AICP (602) 382-6824 ngriemsmann@swlaw.com

December 11, 2023

Planning Hearing Officer Planning & Development Department City of Phoenix 200 West Washington Street Phoenix, AZ 85003

Re: Stipulation Modification Request for the Property located at the Southeast Corner of Thistle Landing Drive and 48th Street, Case No. Z-127-96-6

Dear Planning Hearing Officer:

On behalf of Thistle Income Partners, LLC ("Thistle"), we are pleased to submit this request for Planning Hearing Officer ("PHO") approval of proposed modifications to the stipulations of approval associated with the approximately 38.3 gross acres located at the southeast corner of Thistle Landing Drive and 48th Street (shown on <u>Exhibit A</u>), otherwise known as Maricopa County Assessor's Office Parcel Numbers (APN) 301-84-762, 301-84-763, 301-84-764, and 301-84-765 (the "Property"). More specifically, this application requests stipulation modifications to Case No. Z-127-96-6, which were previously approved for this Property.

The purpose of the letter is to provide a summary of the proposed modifications, as more detailed on the enclosed materials.

# A. **Background**

According to the City of Phoenix Zoning Index Map (A11) (<u>Exhibit B</u>), the Property is subject to two (2) separate zoning cases—referred to in this letter as "Zoning Case 1" and "Zoning Case 2".

• Case No. Z-10-96-6, approved by the City Council on February 7, 1996, governing <u>a small portion</u> of the Property at the northeast corner ("**Zoning Case 1**"); and

Planning Hearing Officer December 11, 2023 Page 2

• Case No. Z-127-96-6, originally approved by the City Council on December 16, 1996, and later modified by PHO Case Z-127-96-6—PHO-1-97 approved by the City Council on November 12, 1997 ("Zoning Case 2")

Arguably, Zoning Case 2 applies to the entire Property and supersedes Zoning Case 1 as it relates to this Property. That said, there is discrepancy with respect to the northeast corner of the Property (where the roadway alignment for Thistle Landing Drive begins to veer north from its standard east/west alignment).

To explain, Zoning Case 2 (which was approved after Zoning Case 1) shows the entire Property, including the portion of the Property at the northeast corner (as shown in <u>Exhibit C</u>), in the site plan submitted alongside Zoning Case 2. It therefore appears the intent was for Zoning Case 2 to rezone the entire Property, including the northeast corner.

That said, the City's Zoning Index Map does not include the northeast corner of the Property within the boundaries of Zoning Case 2. Further, while the northeast corner of the Property was included in the overall site plan submitted with Zoning Case 2, there is no underlying legal descriptions included with Zoning Case 2 showing the City's Zoning Map was actually modified to include the northeast corner of the Property within the zoning area for Zoning Case 2.

Therefore, based on the above, we are requesting modification to Zoning Case 2 (effecting the majority of the Property) as well as Zoning Case  $1^1$  (effecting the northeast corner of the Property) in order to "clean-up" this discrepancy and to update the 27 year old conditions to reflect the proposed redevelopment of the property.

# B. **Project Overview**

The Property is currently zoned Commerce Park/General Commerce Park Option ("CP/GCP") and is developed with four (4) one-story office buildings (which are mostly vacant) and large supportive surface parking lots. Thistle is proposing to redevelop the Property as a state-of-the-art technology center consisting of five (5) separate buildings (the "Project").

While focused toward data center users, in developing this Project, the intent is to complement and support the existing technology and innovation companies/campuses located in the Ahwatukee area. The Project will also provide a home to advanced internet-based businesses and those that need to locate in proximity to high-capacity computer server facilities.

Due to the Property's location between more intensive office and light-industrial flex type structures/uses to the east and south and residential dwellings to the west and north, the Project

<sup>&</sup>lt;sup>1</sup> Modifications to Zoning Case 1 are via separate PHO application.

Planning Hearing Officer December 11, 2023 Page 3

has been carefully designed to provide a transitional scale of massing, uses and landscaping to best fit the surrounding context.

For example, the five (5) proposed new buildings will have a maximum height of 56-feet, similar in scale and appearance to other "Class A" type office park developments. To provide both a buffer as well as design enhancements abutting the surrounding public rights-of-way, the Project will provide substantial building and landscape setbacks that exceed the minimum code requirements applicable to CP/BP structures. The Project's required substation has been strategically located in the southeast corner of the Site, which enables the substation to be screened by the proposed buildings from view of the surrounding residences.

In addition, the Project will add additional landscape enhancements around its perimeter to provide a shaded walking environment as well as a unique 2+ acre publicly accessible "parklet" at the northeast corner of the Property, which will provide recreational opportunities for nearby neighbors.

As shown in the enclosed site plan and conceptual elevations, the Project is compatible with the existing industrial, commercial and office uses in the surrounding area. The current site is outdated and is designed for call center use, density, parking, and traffic; this type of use is also a lower economic driver. Instead, the proposed Project will produce lower impacts to the to the surrounding neighborhood by (i) significantly reducing the number of employees on site daily (thus reducing traffic in the area) and will decrease the parking by over 90%, and (ii) adding pedestrian amenities lacking in the immediate area. By changing to a less "traffic" intensive primary use (data center), providing updated neighborhood enhancing/contextually appropriate architecture, and adding shaded pedestrian walking routes with a 2+ acre publicly accessible "parklet", the Project will be an enhancement and benefit to the community.

In order to facilitate development of the Project, Thistle will utilize the existing CP/GCP development rights and underlying zoning provisions thereof with proposed modifications to the approved conditions of approval, which are discussed in more detail below.

# C. <u>Stipulation Review Z-127-96-6—PHO-1-97 (Zoning Case 2)</u>

1. That development be in general conformance with the site plan dated, October 15, 1997 December 7, 2023 as may be modified by the following stipulations, and the Development Services Department AS APPROVED BY THE PLANNING AND DEVELOPMENT DEPARTMENT.

**<u>Request</u>**: Modification to match proposed design and technical correction. This change will require compliance with the site plan submitted with this application.

Planning Hearing Officer December 11, 2023 Page 4

2. That the property be subject to a Comprehensive Sign Plan per Section 705.JJJ of the Zoning Ordinance. The sign plan shall convey a sense of continuity between the buildings and the property as a whole.

**<u>Request</u>**: Deletion. The Project is no longer multi-tenant office buildings. A comprehensive sign plan for the Project is not necessary. Signage will comply with the standards of the City of Phoenix Zoning Ordinance for such development.

3. That all buildings within the project shall be harmonious with each other and each building elevation shall be consistent and continuous in design and materials around the building, as approved by the *Development Services Department* **PLANNING AND DEVELOPMENT DEPARTMENT**.

**<u>Request</u>:** Technical correction.

- 4. That the following right-of-way dedications be provided:
  - a. A 55-foot half street and landscape/sidewalk for 48th Street:
  - b. A 33-foot half street and a l0-foot landscape/sidewalk easement for Thistle Landing drive; and
  - *c.* A 35-foor half street and a 10-foot landscape/sidewalk easement for 50<sup>th</sup> Street:
  - *d.* An 18-foot by 18-foot triangle at 48th Street and Thistle Landing Drive.

**<u>Request</u>**: No change requested.

5. Additional right-of-way dedications may be required upon review of the final approved Traffic Impact Study by the Street Transportation Department.

**Request:** No change requested.

6. The developer shall construct all streets within and adjacent to the development with paving, curb, gutter, sidewalk, streetlights, median islands, landscaping and other incidentals as per plans approved by the City.

**<u>Request</u>**: No change requested.

7. That no buildings shall exceed one story 56-FEET in height.

**<u>Request</u>**: Modification to match proposed design. As discussed previously, the proposed use will be for a data center, which require additional interior height for operational uses.

Planning Hearing Officer December 11, 2023 Page 5

The proposed use cannot be developed in a one-story configuration. As such, in order to accommodate this Project, this application requests to modify this stipulation so that the maximum permitted building height is in conformance with the Zoning Ordinance's baseline standards for the CP/GCP zoning district (which is the Property's underlying zoning). In view of this stipulation modification, as shown by the site plan, the Project's proposed buildings will be substantially setback from the adjacent residential neighborhoods and multi-family homes to provide an appropriate transition.

8. That a landscaped entryway feature be provided at the northwest corner of the site as approved by the Development Services Department.

**<u>Request</u>**: Deletion. The Project is not a commercial center. Substantial landscaping will be provided along the perimeter of the Site; however, given the proposed use, an entryway feature is not appropriate.

# 9. That landscaped pedestrian walkways be provided throughout the site connecting to buildings and adjacent rights of way as approved by the Development Services Department.

**<u>Request</u>**: Deletion. The Project is no longer multi-tenant office buildings. Based on the proposed use of the Project, providing landscaped pedestrian walkways throughout the site connecting to buildings and adjacent rights-of-way is not applicable for the Project. A detached sidewalk with associated landscaping will be provided adjacent to the public roadway.

# D. <u>Summary</u>

This is a request to approve modifications to two (2) zoning cases that were approved for this Property over 25 years ago (between 1996 and 1997). If approved, this application will accommodate the redevelopment of an outdated office development with Thistle's state-of-the-art technology center consisting of four (4) new buildings with a focus on data center users. The proposed redevelopment of the Property will be an improvement to the Property and will complement the existing technology companies located in the area. The proposed modifications will utilize the existing CP/GCP development rights for an office development, retaining consistency with its existing zoning while simply updating the final land use of the Property.

Planning Hearing Officer December 11, 2023 Page 6

We look forward to discussing this request in more detail with you. In the interim, if you need any additional information, please do not hesitate to contact us.

Respectfully submitted,

Snell & Wilmer

For

Noel J. Griemsmann AICP

Planning Hearing Officer December 11, 2023 Page 7

# **Exhibit A: Site Aerial**



Planning Hearing Officer December 11, 2023 Page 8

### 1448643 14486435 425435 4003 4003 1997 1997 CP/GCP \* 4576 0./SP 9.659 8553 8553 8554 Z-141-97 4551 450.9 4503 4501 HSTLE LAN 4500 4980 4984 4572 4575 4575 4575 4575 4575 4505 4505 4610 4618 IG DR 6159 6059 5059 4557 City Limits CR/GCP CP/GCP\* Phoenix ( Z-127-96 1-6\* Z-141-97 Ź-57-90 15027 15031 15035 15039 15043 15043 15201 15205 15205 15213 7 [12] 152185215 15218218215 4733 4737 4741 4745 4746 477H 15215 15215 4754 4755 4762 4766 4770 4774 15215 5215 15215 12110 1521\$6215 15215 R-4A 15365 1524 C-2 \* Comparison of the second Z-40-98 15424 C-2 \* HGT/WVR Z-166-99 4703 CP/GCP Z-85-96 4603 15450 10.12 10.12 15450 C-2\* 47TH PL 4824 484 491 4928 15457 15461 1545 PLL' 4745 Z-79-95 15462 I FR CHANDLER BLVE C-2\* LAEE T 5025 5045 4923 4607 4609 4651 C-2\* C-2

# Exhibit B: Zoning Index Map A11

Planning Hearing Officer December 11, 2023 Page 9

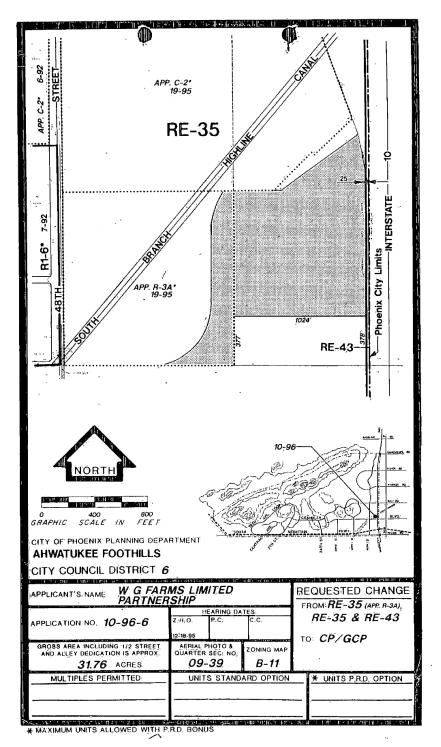


Exhibit C: Northeast Corner

November 14, 1997

M & B Capital Group LLC 2910 East Camelback Road #180 Phoenix. AZ 85016

Dear Applicant:

RE: Rezoing Application No. 127-96-6 - Southeast corner of 48th Street and Thistle Landing (approximately 40.28 acres).

Please be advised that the Phoenix City Council, in accordance with the provisions of Section 506.B.1 of the Zoning Ordinance, has on November 12, 1997, concurred with the recommendation of the Planning Hearing Officer and recommended approval of modification of site plan and any stipulations pertaining to redesign of the site., subject to stipulations.

STIPULATIONS:

- Mod That development be in general conformance with the site plan dated, October 15, 1997. as may be modified by the following stipulations, and the Development Services Department.
- Del That the property be subject to a Comprehensive Sign Plan per Section 705 JJJ of the Zoning Ordinance. The sign plan shall convey a sense of continuity between the buildings and the property as a whole.
- TC 61 That all buildings within the project shall be harmonious with each other and each building elevation shall be consistent and continuous in design and materials around the building, as approved by the Development Services Department.
  - 4. That the following right-of-way dedications be provided:
    - A 55-foot half street and landscape/sidewalk for 48th Street; a.
    - A 33-foot half street and a 10-foot landscape/sidewalk easement for Thistle b. Landing Drive; and
    - A 35-foot half street and a 10-foot landscape/sidewalk easement for 50th Street: C.
    - d. An 18-foot by 18-foot triangle at 48th Street and Thistle Landing Drive.
  - 5. Additional right-of-way dedications may be required upon review of the final approved Traffic Impact Study by the Street Transportation Department.

Winner of the Carl Bertelsmann Prize



November 14, 1997 Ratification 127-96-6 Page 2.

- The developer shall construct all streets within and adjacent to the development with 6. paving, curb. gutter, sidewalk. streetlights, median islands, landscaping and other incidentals as per plans approved by the City.
- That no buildings shall exceed one story in height. 7.
- 8. That a landscaped entryway feature be provided at the northwest corner of the site a approved by the Development Services Department.
- That landscaped pedestrian walkways be provided throughout the site connecting th 9. buildings and adjacent rights-of way as approved by the Development Services Department.

Sincerely,

Mark A. Steele

Principal Planner

RW;law\f;\hearings\pho\rat\127-96-6

c: City Clerk Michelle Dodds Zeke Rios Rick Doell, Development Services/Building Safety Ben Leonard. Public Transit Case File Book a Er Stephen Anderson 2 N. Central, 18th Floor

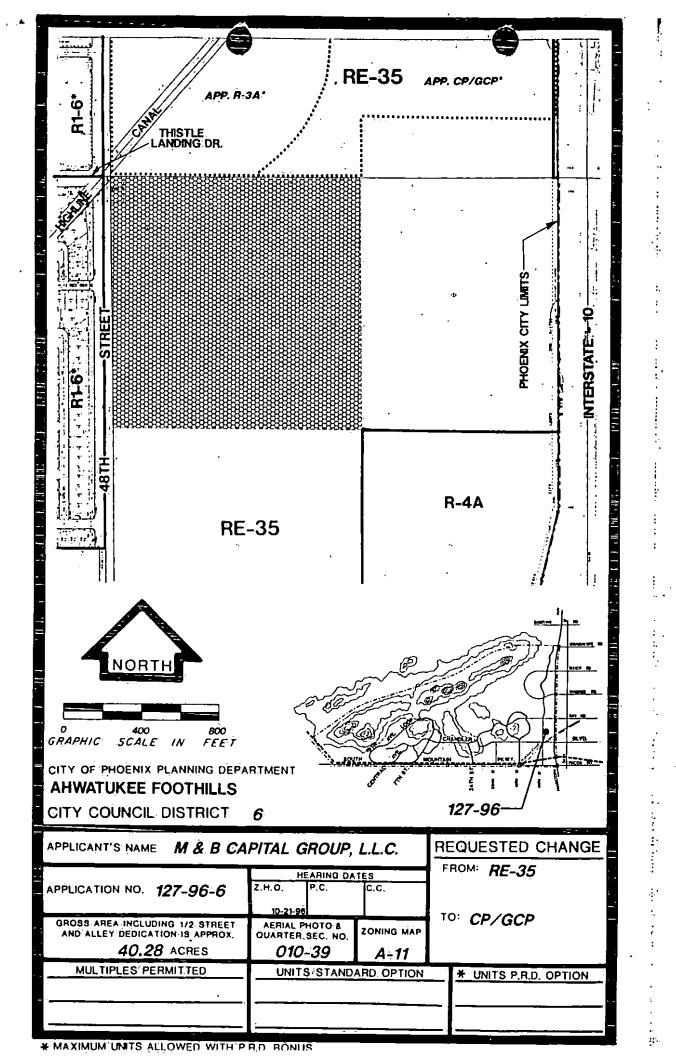
Phoenix, AZ 85004

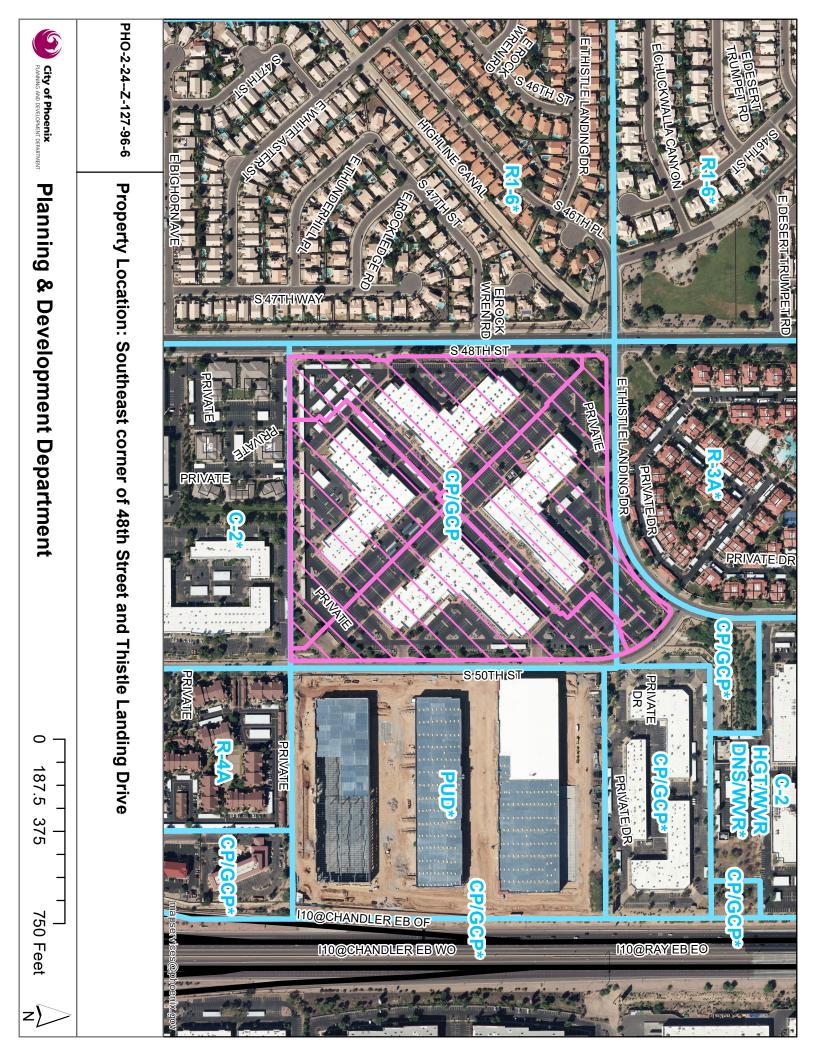
Mod

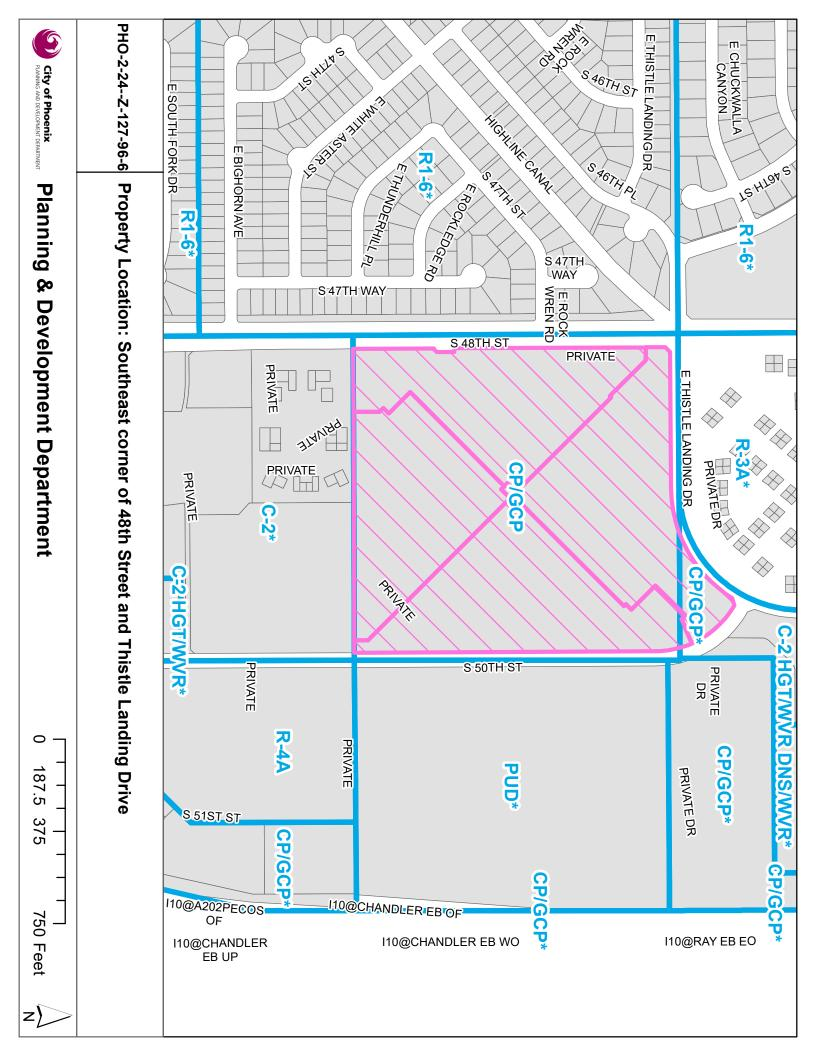
22 × 1

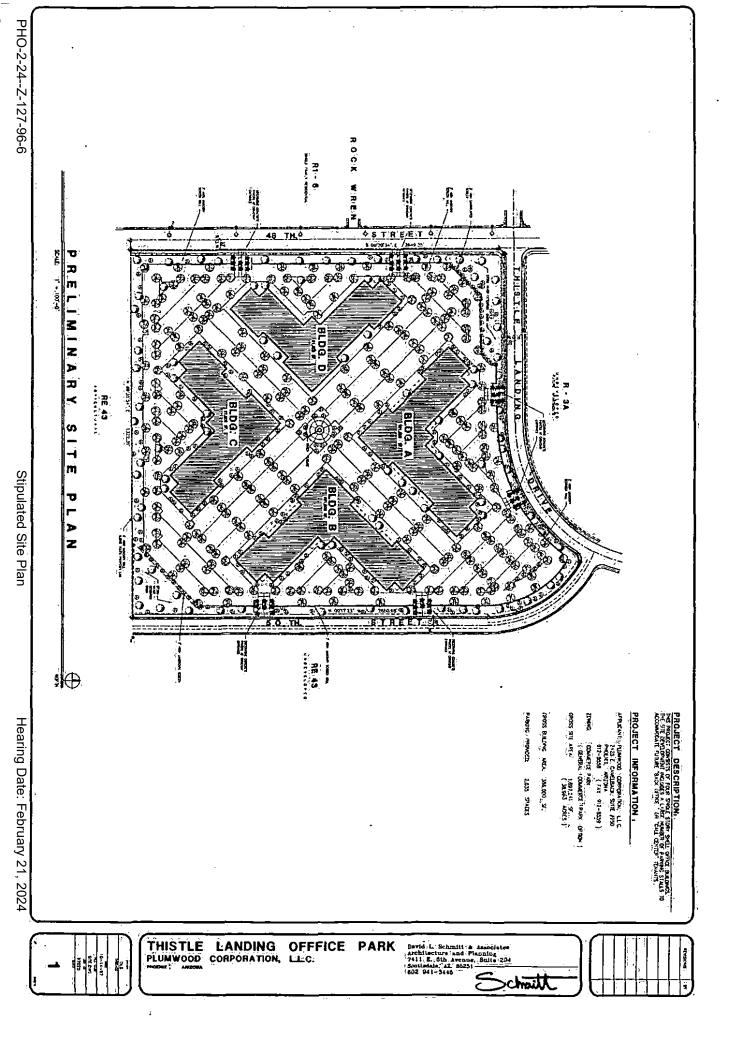
Del

Del

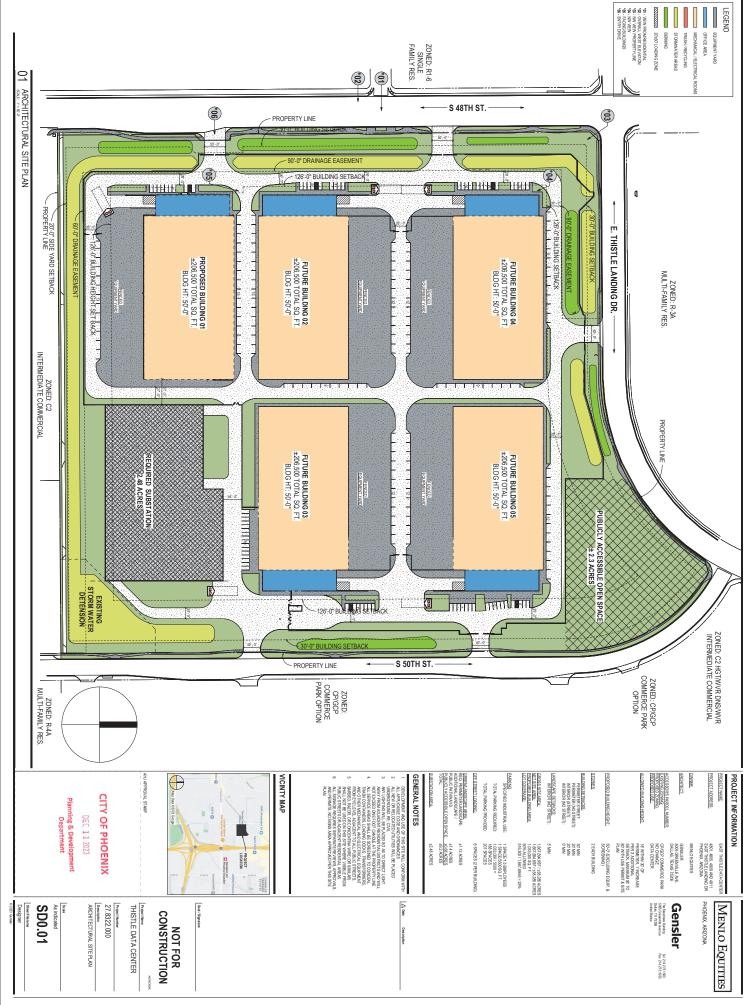












THISTLE DATION SITE PLAN			ZONED: R1-6 SINGLE FAMILY RESIDENTIAL			
ΓΑ C				S 48TH ST.		-0-0-
E Z						
Г E R						
	PROPOSE BUILDIN 01	FUTURE BUILDIN 02		FUTURE BUILDIN 03	E. THISTLE	



Scale 1:80

Date:11-16-2023

ABLASTUDIO.COM

Hearing Date: February 21, 2024

-80

160'

240'

PHO-2-24--Z-127-96-6



# Plant Materials Legend

Red J	Leucophyllum x 'Heavenly Cloud'	Compact Texas Sage 5 gal.	- ,	<ul> <li>Eremophila glabra spp. carnosa</li> <li>Winter Blaze</li> <li>5 gal.</li> <li>Fremophila hygrophana Blue Bells</li> </ul>	Medium Shrubs	Lynn's Legacy Sage 5 gal.	Desert Cassia 5 gal	arge Shrubs	B→ Tecoma x 'Bells of Fire' Bells of Fire 5 gal.		Green Hopseed Bush 5 gal.	Little Leaf Cordia 5 gal.	<ul> <li>Red Bird of Paradise 5 gal.</li> <li>Cordia parvifolia</li> </ul>	Bougainvillea 'Rosenka' Rosenka Bougainvillea 5 gal. Cm-Caesalpinia mexicana	Extra Large Shrubs Size	Vitex agnus-castus Chaste Tree	Ulmus parvifolia 'Bosque' Bosque Elm	Quercus fusiformis Escarpment Oak	Prosopis hybrid Thornless Mesauite	Pistacia chinensis Chinese Pistache	Parkinsonia praecox Palo Brea	Desert Ironwood	+	Eucalyptus papuana	Ebenopsis ebano Texas Ebony	Chitalpa tashkentensis Chitalpa	Tree
Rosa banksiae		Opuntia santa rita Purple Prickly Pear 5 gal.	Bear-grass 5 gal.	<ul> <li>Hesperaloe parviflora 'Brakelights'</li> <li>Brakelights Red Yucca</li> <li>3 gal.</li> </ul>	* Desert Spoon 5 gal.		¢ D D	Agave desmettiana Smooth Leaf Agave 5 gal.	Cacti/ Accents Size	Prostrate Germander 1 gal.				<ul> <li>Convolvulus mauritanicus</li> <li>Ground Morning Glory</li> <li>Eremophila prostrata</li> </ul>	Groundcovers Size	1"/2"	que' 1"/2"	1"	1"/2"	1"/2"	1"/2"	1"/2"	_	1"/2"	1"/2"	s 1"/2"	CAL (in.)

 Nerium oleanuer Little Red Oleander
 Little Red Oleander
 Perovskia atriplicifolia Russian Sage
 Rosmarinus officinalis Rosemary
 Ruellia peninsularis Desert Ruellia 5 gal. 5 gal. 5 gal. 5 gal. <sup>No</sup> Decomposed Granite; 7/8" Screened <sup>Symbol</sup> Carmel - Rock Pros Midiron Sod See Detail 5, Sheet LA6.1 Inerts Kosa banksiae Lady Bank's Rose 5 gal. Qty

Notes: 1. Quantities shown for submittal purposes only. 2. All quantities shown are for the landscape architect's estimating purposes only and therefore are not guaranteed. The contractor shall calculate quantities based on this drawing set. 3. All trees shall comply with the latest amended edition of the "Arizona Nursery association - recommended tree specifications."

EQUIPMENT YARD	OFFICE	

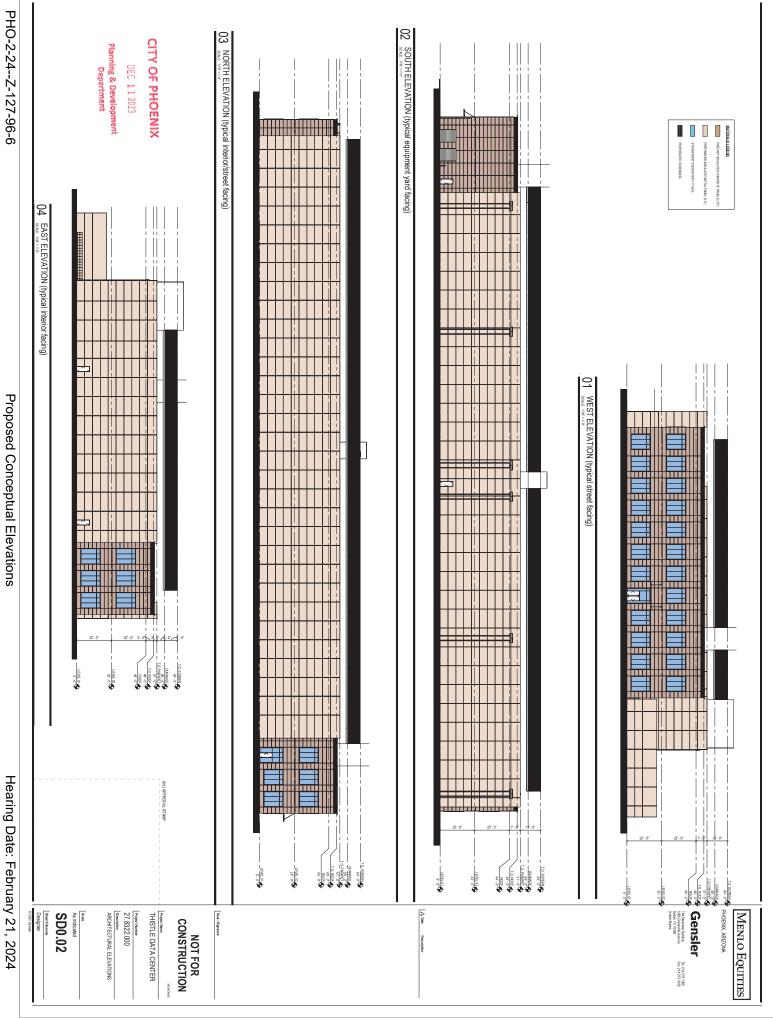
FACILITY

CITY

OF PHOENIX

Planning & Development Department

DEC 11 2023



November 12, 1997

### Motion

The Planning Hearing Officer moved to recommend approval of the requested site plan modification and denial of the request for ingress/egress to 16th Place.

### **Stipulations**

- 1. That development be in general conformance to the preliminary site plan dated April 28, 1995, except as may be modified by the Development Review process or the stipulations below. This includes recording of the vehicular common access easement on the subject properties which would allow the adjacent property joint access rights. That the site located at the southeast corner of 16th Place and Bethany Home Road be developed in general conformance to the site plan dated October 15, 1997, as may be modified by Zoning Adjustment application 485-97-6.
- 2. That through the Development Review process proof be provided that all structures are in compliance with Phoenix Building and Fire Code standards for commercial buildings.
- 3. That the applicant shall construct a six-foot masonry wall to screen the parking areas from adjoining properties as may be approved by the Development Services Department.
- 4. That no ingress or egress be allowed onto 16th Place.

Mr. Nelson declared a possible conflict of interest and withdrew from the voting body on Item 21C.

DISTRICT 6 -OWNER: M & B CAPITAL GROUP LLC REPRESENTATIVE: STEPHEN ANDERSON

C. Application: 127-96-6: Request for modification of site plan and any stipulations pertaining to redesign of the site for a parcel located on the southeast corner of 48th Street and Thistle Landing (approximately 40.28 ac.). Existing zoning is CP/GCP.

The Village Planning Committee did not review the application or forward a recommendation.

November 12, 1997

The Planning Hearing Officer stated that the proposal is consistent with the original concept and in keeping with other stipulations on the site. He noted that stipulations requiring consistent architecture could be enhanced with pedestrian linkages between each of the buildings and that given the new orientation of the site, an entry feature should be incorporated into the site.

### <u>Motion</u>

The Planning Hearing Officer moved to recommend approval of the request with modified and additional stipulations as follows:

### **Stipulations**

- 1. That development be in general conformance with the <del>conceptual</del> site plan dated August 28, 1996, October 15, 1997 as may be modified by the following stipulations, and the Development Services Department.
- 2. That the property be subject to a Comprehensive Sign Plan per Section 705.JJJ of the Zoning Ordinance. The sign plan shall convey a sense of continuity between the buildings and the property as a whole.
- 3. That all buildings within the project shall be harmonious with each other and each building elevation shall be consistent and continuous in design and materials around the building, as approved by the Development Services Department.
- 4. That the following right-of-way dedications be provided:
  - a. A 55-foot half street and landscape/sidewalk for 48th Street;
  - b. A 33-foot half street and a 10-foot landscape/sidewalk easement for Thistle Landing Drive; and
  - c. A 35-foot half street and a 10-foot landscape/sidewalk easement for 50th Street;
  - d. An 18-foot by 18-foot triangle at 48th Street and Thistle Landing Drive.
- 5. Additional right-of-way dedications may be required upon review of the final approved Traffic Impact Study by the Street Transportation Department.
- 6. The developer shall construct all streets within and adjacent to the development with paving, curb, gutter, sidewalk, streetlights, median islands, landscaping and other incidentals as per plans approved by the City.

- That no buildings shall exceed two stories in height and that either building 1 or 5 shall not exceed one story in height.
- 8. That a landscaped entryway feature be provided at the northwest corner of the site as approved by the Development Services Department.
- 9. That landscaped pedestrian walkways be provided throughout the site connecting the buildings and adjacent rights-of way as approved by the Development Services Department.

Mayor Rimsza said Item 21C would hold its place on the agenda until a quorum.

Mr. Nelson returned to the voting body.

**ITEM 22** 

DISTRICT 8 -ZONING CASE 30-97-8 CLAIRIFYING STIPULATIONS OWNER: JOHN C. OERTLE, SR. REPRESENTATIVE: STEPHEN ANDERSON - F-2700

The Council heard request to approve corrected stipulations for Rezoning Application heard and approved by the City Council on July 2, 1997.

Application: 30-97-8; Request: Commercial retail center; From: S-1 To: C-2; Acreage: 9.98; Location: SWC of 40th Street and Southern Avenue.

The South Mountain Village Planning Committee recommended this request be approved with Planning Commission stipulations. The Planning Commission recommended approval, with stipulations.

On July 2, 1997, the City Council approved with stipulations Rezoning Application 30-97-8, a request for C-2 zoning located at the southwest corner of 40th Street and Southern Avenue. The approval letter for this application contained 16 stipulations which were the original staff-recommended stipulations and were contained in the City Council's agenda. At the July 2, 1997 Council hearing, Councilman Williams' motion was to approve the request with Staff and Village Planning Committee stipulations. This is not reflected in the final approval letter as this set of stipulations was not included in the Council agenda. This item requests that a corrected letter be generated to reflect Councilman Williams' motion.

The South Mountain Village Planning Committee reviewed this application on May 13, 1997, and again on June 10, 1997. The Planning Commission reviewed the request on May 14, 1997. At the second meeting of the South Mountain Village Planning Committee,



# REPORT OF PLANNING HEARING OFFICER ACTION October 15, 1997

Mr. Mark Steele AICP, Principal Planner, Hearing Officer Mr. Randy Weaver, Planner II assisting

# **SUBJECT**

DISTRICT NO.: APPLICATION NO.: OWNER: REPRESENTATIVE: LOCATION:

**REQUEST:** 

127-96-6 M & B Capital Group LLC Stephen Anderson Southeast corner of 16th Place and Bethany Home Road

Modification of stipulations regarding general site plan conformance and any stipulations pertaining to redesign of the site.

# PLANNING HEARING OFFICER'S RECOMMENDATION:

6

The Planning Hearing Officer recommended approval of the requested modified site plan with modified and additional stipulations.

# FINDINGS:

Mr. Stephen Anderson, 2 North Central Avenue, 18th Floor, Phoenix, Az. 85004, presented the request for site plan modification. He noted that the revised site plan contains 4 buildings, all single story clustered in the center of the site with 386,000 square feet of space and 2,635 parking spaces. Mr. Anderson indicated that the high number of parking spaces is shown because typical users of such facilities are requesting large parking areas because of higher numbers of employees than is sometimes recognized in the Zoning Ordinance parking calculations. Mr Anderson stated that drainage patterns in the area are accommodated on the revised plan given it's open nature in the center of the site.

The Planning Hearing Officer stated that the proposal is consistent with the original concept and in keeping with other stipulations on the site. He noted that stipulations requiring consistent architecture could be enhanced with pedestrian linkages between each of the buildings and that given the new orientation of the site, an entry feature should be incorporated into the site.

# MOTION:

The Planning Hearing Officer moved to recommend approval of the request with modified and additional stipulations as follows:

Planning Hearing Officer October 15, 1997
 Page 4



# STIPULATIONS:

- That development be in general conformance with the conceptual site plan dated August 28, 1996, October 15, 1997 as may be modified by the following stipulations, and the Development Services Department.
- 2. That the property be subject to a Comprehensive Sign Plan per Section 705.JJJ of the Zoning Ordinance. The sign plan shall convey a sense of continuity between the buildings and the property as a whole.
- 3. That all buildings within the project shall be harmonious with each other and each building elevation shall be consistent and continuous in design and materials around the building, as approved by the Development Services Department.
- 4. That the following right-of-way dedications be provided:
  - a. A 55-foot half street and landscape/sidewalk for 48th Street;
  - b. A 33-foot half street and a 10-foot landscape/sidewalk easement for Thistle Landing Drive; and
  - c. A 35-foot half street and a 10-foot landscape/sidewalk easement for 50th Street;
  - d. An 18-foot by 18-foot triangle at 48th Street and Thistle Landing Drive.
- 5. Additional right-of-way dedications may be required upon review of the final approved Traffic Impact Study by the Street Transportation Department.
- 6. The developer shall construct all streets within and adjacent to the development with paving, curb, gutter, sidewalk, streetlights, median islands, landscaping and other incidentals as per plans approved by the City.
- That no buildings shall exceed two-stories in height and that either building 1 or 5 shall not exceed one story in height.
- 8. That a landscaped entryway feature be provided at the northwest corner of the site as approved by the Development Services Department.
- <u>That landscaped pedestrian walkways be provided throughout the site connecting the buildings and adjacent rights-of way as approved by the Development Services</u> Department.

F:\hearings\PHO\sum\1015127966